Asian Journal of Soil Science and Plant Nutrition



8(1): 1-13, 2022; Article no.AJSSPN.79780 ISSN: 2456-9682

Effect of Altitudinal Gradient and Selected Land-use Systems on the Physicochemical Properties of Soils in the Eastern Flank of Mount Cameroon

Eleanor E. Tangunyi¹, Godswill A. Asongwe^{1*}, Kenneth Mbene², Norbert N. Fomenky³, Irene B. Bame⁴, Lotsmart N. Fonjong⁵ and Aaron S. Tening⁶

¹Department of Environmental Science, Faculty of Science, University of Buea, P.O.Box 63, Buea, Cameroon.

²Department of Chemistry, Higher Teacher Training College, University of Yaounde 1, P.O.Box 47, Yaounde, Cameroon.

³Department of Chemistry, Faculty of Science, University of Buea, P.O.Box 63, Buea, Cameroon. ⁴Institute of Agricultural Research for Development (IRAD), Bambui, Cameroon, P.O.Box 50, Bamenda, Cameroon.

⁵Department of Women and Gender Studies, Faculty of Social and Management Sciences, University of Buea, P.O.Box 63, Buea, Cameroon.

⁶Department of Agronomic and Applied Molecular Sciences, Faculty of Agriculture and Veterinary Medicine, University of Buea, P.O.Box 63, Buea, Cameroon.

Authors' contributions

This work was carried out in collaboration between all authors. Authors EET, GAA, LNF and AST designed the study and data collection instrument, collected the data, performed the statistical analyses and co-wrote the draft with the assistance of authors KM, NNF and IBB. All authors read and approved the final manuscript.

Article Information

DOI: 10.9734/AJSSPN/2022/v8i130129

Open Peer Review History:

This journal follows the Advanced Open Peer Review policy. Identity of the Reviewers, Editor(s) and additional Reviewers, peer review comments, different versions of the manuscript, comments of the editors, etc are available here: https://www.sdiarticle5.com/review-history/79780

> Received 02 November 2021 Accepted 04 January 2022 Published 05 January 2022

Original Research Article

ABSTRACT

The physicochemical properties of soils within the Mount Cameroon region are constantly changing due to their altitudinal gradient and diverse land-use systems. This modification poses a threat to the inhabitants of this area as their livelihood depends on these soils. Information about

*Corresponding author: Email: asongwe2003@gmail.com;

an impact of altitude and land-use systems on soil physicochemical properties in the eastern flank of Mount Cameroon is scanty and needs investigation. Soil samples, collected from different landuse systems along altitudinal gradients within the Buea zone (older lava flow) and Ekona zone (20th century lava flow), were analysed for their physicochemical properties using standard methods. The relationships among soil properties; altitude and land-use systems were established using correlation analysis and the analysis of variance (ANOVA). Sand and clay varied significantly (p<0.05) with altitude. Soils under mixed cropping with legumes had the highest pH values while those under mixed cropping without legumes had the lowest pH values. Calcium (Ca²⁺) and magnesium (Mg²⁺) dominated the exchange complex. Total nitrogen (N) and organic carbon (OC) ranged from 0.18 % and 1.50 %, respectively in soils under mixed cropping without legumes to 0.81 % and 6.55 %, respectively in soils under fallow land. There were significant (p<0.05) positive correlations between pH and Ca2+, pH and effective cation exchange capacity (ECEC), pH and moisture content (MC), and Ca²⁺ and MC. Soils from the Ekona zone located at the leeward side of the mountain and receiving more essential nutrients from the weathering of the young lava flow had a better-quality potential compared to soils from the Buea zone located at the foot of an older lava flow. The Ekona zone could be harnessed for extensive agricultural activities. Management practices should therefore take into account all cultural practices, which enrich soils for sustainable crop production and soil maintenance.

Keywords: Soil physicochemical properties; land-use systems; altitude; Mount Cameroon.

1. INTRODUCTION

The rate of soil degradation depends on landuse systems, soil types, topography, high population pressure, inappropriate agricultural practices, massive deforestation of natural forest (farm expansion, fuel, and construction), agricultural expansion (cultivation of steep slopes and marginal areas), rugged nature of the biological landscape. properties and management strategies [1-6]. High pH and organic matter had been observed for soils under Gmelina aborea than those under Pinus canaborea, Treculia africana, agro forestry and fallow. They observed high phosphorus (P) in fallow compared to other land-use systems [7,8]. Found increased nutrient mining, soil erosion, and limited nutrient management which leads to declining soil quality and productivity in many parts of Ethiopia, is more pronounced in highly rugged agrarian landscapes where land use influences and topographic variation dominate. Furthermore, [9] reported marked changes in soil morphological, physical and chemical properties, which resulted to accelerated pedogenic processes, and a decline in fertility of soils under traditional farming than forestland use [10]. Reported that the long-term cultivation of soils in the Dagdami river catchment in Turkev significantly (p<0.05) decreased the Soil Organic Matter content [11]. Reported that the physical and chemical properties of Andosols in Cameroon were significantly affected by the management strategies and crops under cultivation (Theobroma cocoa, Carica papaya

etc) [12]. Similarly reported significant effect of eucalyptus on soil physicochemical properties in the North West region of Cameroon. Continuous cropping on sub humid soils greatly reduced crop yield and potassium uptake when no fertilizer was applied [13]. Therefore, soils have various potentials to support different land-use systems.

The success in soil management to maintain soil quality depends on an understanding on how soils respond to agricultural practices over time [2]. For this reason, recent interest in evaluating soil quality has been stimulated by increasing awareness that the soil is a critical important component of the earth's biosphere, functioning not only in the production of food and fibre but also in the maintenance of local, regional and worldwide environmental quality [14-16].

The eastern flank of mount Cameroon is one of the areas of increasing human activities as a result of the increase in population over the years. These activities, together with natural processes, alter the soil colloids, which eventually will affect the soil's capacity to retain hazardous substances dumped into the environment through surface or land filling. The contribution by rural farmers, particularly women, in protecting these soil colloids through different land-use systems is a vital first step in recognising the role played by the rural farmer in sustainable management of the fragile tropical environment. Information on the effect of landuse systems on soil quality, to aive

recommendations for optimal and sustainable utilizations for the existing land is scanty. The purpose of this work was to provide information on the sustainability of agricultural land-use systems on soil quality in the eastern flank of mount Cameroon.

2. MATERIALS AND METHODS

The study area is situated between 300 and 1000 m above sea level (m a.s.l) (Fig. 1). The area is made up of the Buea zone (latitudes $04^{\circ}09.323$ 'N and $04^{\circ}08.750$ 'N; longitudes $009^{\circ}14.425$ 'E and $009^{\circ}18.264$ 'E) and the Ekona zone (latitudes $04^{\circ}13.572$ 'N and $04^{\circ}13.818$ 'N; longitudes $009^{\circ}19.449$ 'E and $009^{\circ}19.709$ 'E). The Buea zone is on the windward side of mount Cameroon with a mean annual rainfall of 2156 mm [17] while the Ekona zone is on the leeward side of the mountain with a mean annual rainfall

of 1618 mm [18]. The farming operations in the study area were both mechanised by Cameroon Development Corporation (CDC) and subsistence by the rural farmers. The latter was chosen for this exercise because the majority of the farming activities in this area as in other developing countries are carried out by rural farmers [19]. An information on agricultural landuse systems commonly practiced in this area by collected the farmers was using open questionnaires. Mixed cropping without legumes, mixed cropping with legumes, sole cropping and fallow were the common land-use systems in the study area (Table 1). Crops that are commonly grown in this area included cassava (Manihot esculentus), maize (*Zea* mays), beans (Phaseolus sp), groundnuts (Arachis hypogeal), potatoes sweet (Ipomoea sp), okra (Abelmosehus esculentus) and tomatoes (Lycopersicon esculentus).

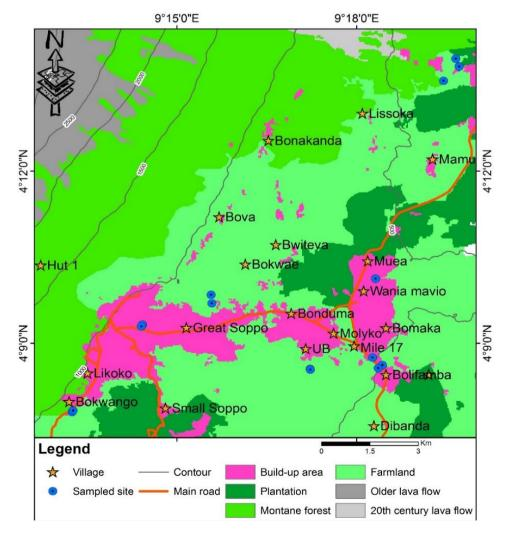


Fig. 1. Map of study area showing the different sampling sites

Sample No	Sampling site	Location	Altitude (ma.s.l)	Land-use system
1	Bokwango	04 09.323N	880	Mixed cropping-N*
	-	009 14.425E		
2	Bokwango	04 07.801N	938	Fallow land
	-	009 13.250E		
3	Clerks Quarters	04 07.827N	919	Mixed cropping-L*
		009 13.268E		
4	Clerks Quarters	04 09.293N	882	Sole cropping
		009 14.405E		
5	Molyko	04 08.551N	580	Mixed cropping-N
		009 17.222E		11 0
6	Molyko	04 08.538N	575	Fallow land
	,	009 17.225E		
7	Bunduma	04 09.695N	770	Mixed cropping-L
		009 15.583E		11 5
8	Bokwai	04 09.844N	784	Sole cropping
		009 15.572E		11 5
9	Mile 16	04 10.123N	542	Mixed cropping-N
		009 18.314E		3
10	Mile 16	04 08.619N	490	Fallow land
		009 18.430E		
11	Mile 17	04 08.565N	510	Mixed cropping-L
		009 18.360E		11 5
12	Muea	04 08.750N	507	Sole cropping
		009 18.264E		5
13	Ekona	04 13.572N	412	Mixed cropping-N
-		009 19.449E		3
14	Ekona	04 13.955N	402	Fallow land
		009 19.653E		
15	Ekona	04 13.821N	398	Mixed cropping-L
		009 19.709E		
16	Ekona	04 13.818N	400	Sole cropping
		009 19.709E		cons stopping
		ithout logumes: L -		

Table 1. Sampling sites, location and land-use systems within the study area

*N= without legumes; L = with legumes

Soil samples were collected from the different land-use systems following altitudinal gradient. Sampling points were established using the Global Positioning System (GPS. The moist soil colours were determined using the Munsell soil colour charts [20].

Sixteen surface (0-20 cm) soil samples were collected in two sets from the study area. The fresh weights of one set were recorded for moisture content determination at 105°C. The samples of the second set (of this set, under each land use, four subsamples were collected and then bulked) were air-dried and grind to pass through a 2-mm sieve. Particle size distribution was determined by the hydrometer method [21]. Moisture content (MC) was determined using the gravimetric method [22].

The soil pH was measured potentiometrically, in distilled water using a soil to extraction solution

ratio of 1:2.5 (w/v) [23]. Total nitrogen (Tot. N) and organic carbon (OC) were determined by the Kjeldahl and Walkley-Black wet oxidation methods, respectively [24]. Available phosphorus (Avail. P) was extracted by Bray-1 procedure and determined using the molybdate blue procedure described by [25]. Measurements for P were made at 885 nm on а Philips Pyre Unicam uv/vis spectrophotometer.

Exchangeable calcium (Ca^{2+}) , magnesium (Mg^{2+}) , potassium (K^+) and sodium (Na^+) were extracted using one normal ammonium acetate solution (pH 7) [26]. Exchangeable aluminium (Al^{3+}) was extracted using 1M KCI [27] and determined using the pyrocatechol violet method. The ECEC was calculated as the sum of the exchangeable bases $(Ca^{2+}, Mg^{2+}, K^+, and Na^+)$ and exchange Al^{3+} [24].

The statistical package from social science (SPSS-17) and Excel-2007 tools were used for the analysis of the data. Soil data was subjected to correlation analysis to establish the relationship between soil properties. The relationships among soil properties, altitude and the land-use systems were established using the analysis of variance (ANOVA) in which treatment means were compared with Fisher's protected LSD (p<0.05).

3. RESULTS AND DISCUSSION

3.1 Physicochemical Properties of Soils under Different Land-use Systems

Soil colour ranged from dark yellowish brown to very dark greyish brown (Table 1). Soils under mixed cropping without legumes and sole cropping had colours ranging from dark reddish brown (5YR 3/3) to brown (7.5YR 4/4) and dark yellowish brown (10YR 4/4) to dark brown (10YR 3/3), respectively. Soil colour under mixed cropping with legumes and fallow land ranged from strong brown (7.5YR 4/6) to very dark brown (7.5YR 2.5/3) which could be reflecting higher organic matter content, relative to soils under mixed cropping without legumes and sole cropping. Soil colour gives an indication of organic matter and chemical constituents of soils [20].

The particle size distribution of the soils under the different land-use systems is shown in Table 2. The soils under the different land-use systems ranged from sandy loam (altitude 880-938 m) to clay (altitude 542-784 m) in the Buea zone. Those of the Ekona zone were sandy loam (altitude 398-412 m). This finding corroborates the report of [28] that soil properties also varied with altitude. In a study in the Warandhab Area in Ethopia [4] reported that the sand and clay fraction were significantly (P < 0.01) affected by the interaction of land use. In general the majority of the soils in this present study were either sandy loam or clay loam indicating that the soils, due to their young nature, have not been highly weathered and are not pedologically mature [11].

The soils were generally acidic with pH in water ranging from 4.83 to 6.47 (Table 3).

Sample	Altitude	Soil colour	Sand S	ilt Clay Te	xtural class	6
Νο	/land-use system*				%	
1	A1MN	7.5YR 4/4	59.71	30.11	10.18	Sandy loam
2	A1F	7.5YR 4/6	51.75	21.50	26.75	Sandy clay loam
3	A1ML	10YR 3/3	53.82	19.28	26.90	Sandy clay loam
4	A1S	7.5YR 4/4	71.39	21.50	7.11	Sandy loam
5	A2MN	5YR 3/3	37.78	25.97	36.25	Clayey loam
6	A2F	10YR 2/2	33.17	26.08	40.75	Clayey loam
7	A2ML	7.5YR 2.5/3	23.61	21.57	54.82	Clayey
8	A2S	5YR 4/3	31.46	25.02	43.51	Clayey
9	A3MN	5YR 3/3	22.33	27.35	50.32	Clayey
10	A3F	7.5YR 2.5/3	37.68	23.57	38.75	Clayey loam
11	A3ML	7.5YR 3/2	43.75	25.35	30.90	Clayey loam
12	A3S	10YR 4/4	31.75	25.21	43.04	Clayey
13	A4MN	7.5YR 4/2	29.82	27.57	42.61	Clayey loam
14	A4F	7.5YR 3/1	59.75	27.35	12.90	Sandy loam
15	A4ML	7.5YR 2.5/3	59.82	25.21	14.97	Sandy loam
16	A4S	10YR 3/3	54.46	26.90	18.64	Sandy loam

Table 2. Particle size distribution and colour of soils in the eastern flank of mount Cameroon

*A1= 880-938 m a.s.l; A2 = 580-784 m a.s.l; A3 = 490-542 m a.s.l; A4 = 398-412 m a.s.l; MN = Mixed cropping without legumes; F = Fallow land; ML = Mixed cropping with legumes; S = Sole cropping

Sample No	Altitude/ land- use*	рН (Н₂О)	00	Tot. N	C/N	Avail. P	Ca ²⁺	Mg ²⁺	K⁺	Na⁺	Al ³⁺	ECEC	MC
			%	, 0		(mg kg ⁻¹) 3.58			cmol _c	kg⁻1			(%) 28.00
													20.00
1	A1 MN	5.27	3.21	0.32	10.12		3.68	0.61	0.28	0.05	0.01	4.62	
2	A1 F	5.38	3.82	0.41	9.42	2.42	6.20	2.61	0.43	0.05	0.01	9.29	35.00
3	A1 ML	5.24	3.72	0.41	9.06	3.99	5.59	2.40	0.54	0.06	0.01	8.60	36.00
4	A1 S	5.79	3.46	0.31	11.31	22.89	7.78	1.42	0.80	0.08	0.01	10.09	25.00
5	A2 MN	6.08	2.84	0.35	8.20	24.15	13.38	3.07	1.76	0.05	0.01	18.26	30.00
6	A2 F	5.48	2.62	0.32	8.07	4.12	9.87	2.98	0.54	0.05	0.01	13.45	29.00
7	A2 ML	5.96	1.58	0.29	8.73	0.02	6.08	1.63	0.29	0.09	0.01	8.09	45.00
8	A2 S	4.83	2.45	0.28	8.61	0.25	3.74	1.42	0.18	0.04	0.01	5.39	30.00
9	A3 MN	5.06	1.50	0.18	8.16	14.60	4.26	1.05	0.54	0.03	0.01	5.89	28.00
10	A3 F	5.26	2.02	0.24	8.50	0.66	5.83	3.32	0.27	0.05	0.01	9.48	28.00
11	A3 ML	6.47	2.98	0.32	9.38	52.22	19.55	3.83	1.64	0.04	0.01	25.07	26.00
12	A3 S	5.12	2.12	0.23	9.13	14.82	5.88	2.68	0.80	0.06	0.01	9.43	27.00
13	A4 MN	5.09	2.46	0.28	8.79	5.35	6.97	2.56	0.55	0.03	0.01	10.12	30.00
14	A4 F	6.00	6.55	0.81	8.14	0.73	12.72	3.20	0.24	0.07	0.01	16.24	36.00
15	A4 ML	5.98	5.91	0.62	9.47	0.39	10.96	3.68	0.41	0.06	0.01	15.12	41.00
16	A4 S	5.65	6.05	0.61	9.90	0.66	11.02	3.82	0.46	0.06	0.01	15.37	39.00

Table 3. Physicochemical properties of soils in the eastern flank of mount Cameroon

*A1= 880-938 m a.s.l; A2 = 580-784 m a.s.l; A3 = 490-542 m a.s.l; A4 = 398-412 m a.s.l; MN = Mixed cropping without legumes; F = Fallow land; ML = Mixed cropping with legumes; S = Sole cropping

Soils under mixed cropping with legumes had the highest pH values while those of mixed cropping without legumes had the lowest pH values. The presence of nitrogen fixing legumes could either increase or decrease soil pH depending on the initial acidity of the soil. Calcium and magnesium dominated the exchange complex (Fig. 2), with mean values of 8.3 cmol kg⁻¹ and 2.5 cmol kg⁻¹, respectively. This observation is in line with the work of [29] who also observed high amounts of calcium in soils under selected land utilization types [30]. Stated that calcium acts as a link between clay

particles and organic polymers, which increases aggregate stability of soils. Exchangeable sodium was very low, reflecting the intact nature structure of these of the soils. Hiah concentrations of sodium disperse soil colloids, disintegrating adsorption sites making nutrients not available to plants [31]. The aluminium content of soils in this area was almost unavailable. This could be attributed to the fact that these soils are still young volcanic soils, which have not been highly weathered [32] unlike highly weathered acidic soils that contain significant amount of aluminium [11, 33].

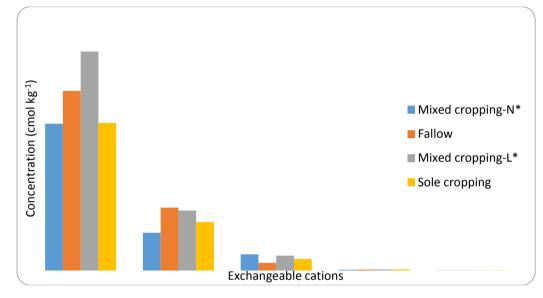


Fig. 2. Concentrations of exchangeable cations in the soils from the different land-use systems (Averaged over altitudes)

*N = without legumes; L= with legumes

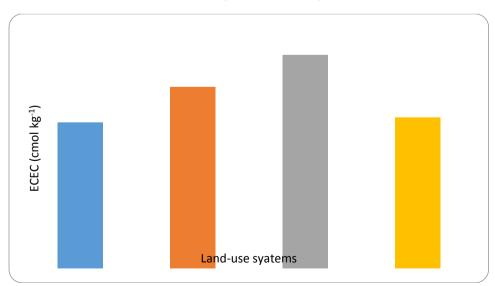


Fig. 3. The ECEC of soils from the different land-use systems (Averaged over altitudes) *N = without legumes; L= with legumes

The ranges for available phosphorus (P) were 3.58-24.15 mg kg⁻¹, 0.66-4.12 mg kg⁻¹, 0.02-52.22 mg kg⁻¹, 0.25-22.89 mg kg⁻¹ for soils under mixed cropping without legumes, fallow land, mixed cropping with legumes and sole cropping, respectively. The concentrations of available P in the soil samples were generally low. This could be related to the high clay content and/or mineralogy of phyllosilicate minerals [11]. Reported a strong phosphate fixation in the soils of mount Cameroon. The high values of P recorded for some of the soils could be attributed to high applications of phosphate fertilizers in order to increase crop yield. Similarly, a high concentration of calcium was recorded in soils that had high values of P. Anions such as phosphates act as carriers for cations thus less leaching of phosphates means less cations will leach and vice versa [34].

Total N and OC respectively ranged from 0.18% to 0.81 % in soils under mixed cropping without legumes and from 1.50 % to 6.55 % in soils under fallow land (Table 3). An insignificant (p>0.05) relationship was observed within the land-use systems and OC, and total N (Table 4). One will expect an organic carbon build up in fallow but this was not significant probably due to the length of the fallow. However, quantitatively, the OC content was higher under fallow systems.

Soils under mixed cropping also showed high insignificant concentrations of organic matter compared to soils under sole cropping and mixed cropping without legumes. The high concentrations could be as a result of appropriate soil amendments [35,36] and the crop cover created by the mixture of plants grown on these soils. Leguminous plants such as beans and groundnuts, which were frequently identified under the mixed cropping system, are able to enrich the soil in which they grow by their unique ability to fix atmospheric N. The variations of OC and total N could be as a result of soil tillage, burning, clearing of grass and continuous cultivation, which were the common practices in the study area. [37,38] reported that clearing and burning, in a long run reduces inputs of organic material from vegetation and increase the rate of decomposition. As a result, the natural fertility of the soil is reduced through decreased availability of nutrients [39]. Soils that are continuously being cultivated expose organic matter to rapid decomposition [1].

Carbon-nitrogen (C/N) ratio of the soils had a mean value of 9.65, 9.16, 8.82, and 8.82 for sole

cropping, mixed cropping, and mixed cropping without legumes and fallow land, respectively, These values are less than 15 implying that the rate of mineralisation of nitrogen exceeds that of immobilisation [40]. The moisture content (MC) of the soils ranged from 25% in sole cropping to 45% in mixed cropping. Soils in Ekona had relatively higher values of MC, ECEC and OC indicating that these soils probably had relatively better chances of providing nutrients to plants since these parameters are indicators of a good structure. which will enhance root soil penetration.

Moisture content had a positive significant (p<0.05) correlation with ECEC ECEC (r=0.972) and MC (r=0.982) (Table 5), indicating that water is very crucial for the availability of micro and macro-nutrients to plant. Soil pH had a significant (p<0.05) positive relationship with calcium (r=0.988). There was also a highly significant positively correlation (p<0.01) between calcium and ECEC (r=0.996). This signifies that calcium increases the pH and ECEC of the soil and enhances the latter's coagulating ability. Clay had a negative relationship with OC (r=-0.733), which was not significant at the 5% probability level. This could be due to the fact that the organic matter in association with clay is made up of mainly fulvic acids, which are very soluble, and form loosely bound compounds. It is mostly present in a liquid form unlike humic acid that is available in a semi solid form (colloid) with clay [41].

There was a significant (p<0.05) difference in clay and sand along an altitudinal gradient (Table 6). Soils from the highest altitudinal range (880-938 m a.s.l) had the highest sand fraction (71.39 %) and the lowest clay fraction (7.11 %). This is not unusual as the heavy rainfall in the Buea zone (windward side of the mountain) could be contributing to the washing away of the fine particles of the soil into lower altitudes.

Ekona zone had better soil quality variables compared to the Buea zone probably due to the fact that most of the pyroclastic minerals, ashes and mudflow materials have been washed down into the Ekona zone [11]. The leeward side of the mountain, where Ekona zone is found, is less concave with fewer disturbances compared to Buea zone that is situated in the windward side of the mountain and experiences slight leaching of plant essential nutrients, water and wind erosion [11]. The better quality of the Ekona zone soils may not be unconnected to the

Land-use	Sand	Clay	00	Tot. N	ECEC	Avail. P
			%		(cmol kg⁻¹)	
(mg kg ⁻¹)						
Mixed cropping-N [#]	37.41 ^{a*}	34.84 ^a	2.50 ^a	0.28 ^a	9.72 ^a	11.92 ^b
Fallow land	45.59 ^a	29.79 ^a	3.75 ^a	0.44 ^a	12.12 ^a	1.98 ^a
Mixed cropping-L [#]	45.25 ^a	31.90 ^a	3.54 ^a	0.38 ^a	14.22 ^b	14.15 [°]
Sole cropping	47.27 ^a	28.08 ^{ab}	3.52 ^a	0.36 ^a	10.07 ^a	9.65 ^b

Table 4. Relationship between soil properties and the land-use systems

* Values represent means of four replicates. Values in the same column followed by different letters differ significantly at p< 0.05 according to Fisher's protected LSD

Table 5. Pearson correlation coefficient (r) of some physicochemical properties of soils from the study area

	Sand	Silt	Clay	рН	Ca ²⁺	Mg ²⁺	ECEC	Tot. N	Avail. P	00
Silt	0.037	-								
Clay	-0.834	0.582	-							
	0.264	0.642	0.569	-						
pH Ca²⁺	0.350	0.530	0.779	0.988*	-					
Mg ²⁺	0.888	0.484	0.910	0.659	0.764	-				
EČEC	0.418	0.474	0.602	0.972*	0.996**	0.551	-			
Tot. N	-0.781	0.295	0.474	0.390	0.523	0.672	0.596	-		
Avail. P	-0.310	0.908	0.249	0.325	0.180	0.043	0.105	-0.668	-	
OC	0.946	0.067	0.733	0.408	0.518	0.887	0.588	0.936	0.461	-
MC	0.438	0.639	0.710	0.982*	0.982*	0.623	0.977*	0.486	0.282	0.549

*Significant at the 0.05 level.

**Significant at the 0.01 level.

Altitude	Sand	Clay	00	Tot. N	ECEC	Avail. P
	1)	m)%		(cmol kg ⁻¹) (mg	ı kg⁻¹)	
880-938	59.17 ^{b*}	17.74 ^a	3.55 ^ª	0.36 ^a	8.15 ^ª	8.22 ^a
575-770	31.51 ^ª	43.83 ^b	2.37 ^a	0.28 ^a	11.3 ^a	7.13 ^a
490-542	33.88 ^ª	40.75 ^b	2.15 ^ª	0.24 ^a	12.47 ^a	20.57 ^b
398-412	50.96 ^b	22.28 ^a	5.24 ^a	0.58 ^a	14.21 ^a	1.78 ^a

Table 6. Relationship between some soil properties and altitude

* Values represent means of four replicates. Values in the same column followed by different letters differ significantly at p< 0.05 according to Fisher's protected LSD

Land-use	Respondent	Farming activity	Dominant crop			
system	(%)		Common name	Scientific name		
Mixed cropping-N*	46.0	Clearing and burning, soil tilling, fertilizers,	Cassava	Manihot esculentus		
$(\geq 5 \text{ years old})$		pesticides and herbicides	Sweet potatoes	lpomoea sp		
		1	Maize	Zea mays		
Fallow land	9.0	Non	Elephant grass	Pennistum sp		
(≤ 5 years old)			. 3	1		
Mixed cropping-L*	34.0	Raking, clearing, tilling, insecticide and	Beans	Phaseolus sp		
(≥5 years old)		fertilizer application	Groundnut	Arachis hypogeal		
			Maize	Zea mays		
			Okra	Abelmosehus esculentus		
Sole cropping	11.0	Weeding, raking, tilling, clearing and	Tomatoes only	Lycopersicon esculentus		
(≥5years old)		burning, digging, external outputs	,			

Table 7. Farming operations in the study area

*N = without legumes; L = with Legumes

fact that the Ekona zone that is located at the foot of a younger lava flow is still undergoing weathering thereby releasing more nutrients to the soils of that zone. The Ekona zone could be harnessed for extensive agricultural activities.

For sustained crop production therefore, lesser inputs will be required in the Ekona zone than the Buea zone. This scenario was also observed by [42]. It has been estimated that 75% of soil fertility decline and 85% of water logging are due to agricultural activities [8,43]. It is worth mentioning some of these traditional soil conservation practices have been encouraged in the mount Cameroon region so as to control soil erosion. It has been shown that the traditional method of soil conservation has led to sustainable food production [44,45].

3.2 Farmers' Participation in the Different Land-use Systems

Almost 46.0% of the farmers practiced mixed cropping without legumes. While 34.0% and 11.0% practiced mixed cropping with legumes and sole cropping, respectively, 9.0% practiced the fallow system (Table 7). These findings are not uncommon, as many of the farmers did not have ownership over the land they cultivated and the tendency of maximizing outputs from such lands was evident as they did not exactly know when it would be reclaimed. This fact was also supported by [46]. There is therefore need for these famers to be encouraged through the different mass media [47]. Observed that the television was ranked first in disseminating agricultural technologies among farmers.

4. CONCLUSION

Soils under mixed cropping with legumes and the fallow system possessed better agronomic and soil quality indicators compared to those of sole cropping and mixed cropping without legumes. Sand and clay fractions of the soils varied with altitude indicating that altitude is also responsible for changes in soil properties especially particle size distribution. Ekona zone portrayed better soil quality compared to the the soils were Buea zone as not as weathered as those of Buea zone. Management practices should take into account all cultural practices which enrich soils for sustainable crop production and soil maintenance.

ACKNOWLEDGEMENTS

The authors wish to thank Professor Cheo Emmanuel Suh for his invaluable contributions before and during the execution of this work and Dr Vivian Bih Che for the production of the georeferenced map of the study area. The laboratory assistance by Mr Isaiah Aboh is gratefully acknowledged. Also we acknowledge the financial support from the Cameroon Ministry of Higher Education through the Research Modernisation Allowance.

COMPETING INTERESTS

Authors have declared that no competing interests exist.

REFERENCES

- 1. Sanchez PA. Soil Fertility and Hunger in Africa. Sci. 2002;295:2019-2020.
- Gebeyaw. Assessment of soil fertility 2. variation in different land uses and management practices in Maybar Watershed, South Wollo zone, North Ethopia. International Journal of Environmental Bioremediation and Biodegradation, 2015; 1:15-22,
- Selassie G, Anemut F, Addisu S. The effects of land use types, management practices and slope classes on selected soil physico-chemical properties in Zikre watershed, North-Western Ethiopia. Envtal Sys Rsch. 2015;4(3):1-7.
- Mingistu C, Kibew K, Tarekegn F. Influence of Different land use types and soil depths on selected soil properties related to soil fertility in Warandhab Area, Horo Guduru Wallaga Zone., Oromiya, Ethopia. Int. J Environ Sci Nat Res. 2017;4(2):1-11.
- 5. Elias E. Selected chemical properties of agricultural soils in the Ethiopian highlands: a rapid assessment. South African Journal of Plant and Soil. 2019;36(2):153–156.
- Guadie M, Molla E, Mekonnen M, and Cerd'a A. Effects of soil bund and stonefaced soil bund on soil physicochemical properties and crop yield under rain-fed conditions of northwest Ethiopia, Land. 2020;9(1):1-13.
- 7. Aluko AP, Fagbenro JA. The role of tree species and land use systems in organic matter and nutrient availability in degraded

ultisol of Onne, Southeastern Nigeria. Annual Conference. Soil Science Society of Nigeria, Ibadan, Nigeria; 2000.

- 8. Weldemariam S, Eyasu E, Girmay G. The Effects of Land Use and Landscape Position on Soil Physicochemical Properties in a Semiarid Watershed, Northern Ethiopia. Applied and Environmental Soil Science. 2020:1-20.
- 9. Akamigbo FOR, Asadu CIA. The influence of parent materials on the soils of Southeastern Nigeria. East Afr. Agric. For. J. 2001;48:81-91.
- 10. Goi C. The effects of land use change on soil properties and organic carbon at Dagdami river catchment in Turkey. Journal of Environmental Biology. 2009;30(5):825-830.
- 11. Tellen VA, Yerima BP. Effects of land use change on soil physicochemical properties in selected areas in the North West region of Cameroon. *Envtal Sys Rsch.* 2018;7:1-15.
- 12. Tening AS, Omueti JA, Tarawali G, Mohamed-Saleem MA. Potassium status of some selected soils under different land-use systems in the sub-humid zone of Nigeria. Commun. Soil Sci. Plant Anal. 1995;266:57-672.
- Oloade IA Ajayi IR, Gbadamosi AE, Mohammed OZ, Sunday AG. A study on the effects of soil physicochemical properties on cocoa plantation in Ondo State. Modern Applied Sci. 2010;4:35-43.
- 14. Yao MK, Angui PKT, Konates JET, Tano Y. Effects of land use types on soil organic carbon and nitrogen dynamics in Mid-West Cote d'Ivoire. Eur. J. Sci. Res. 2010;2:211-222.
- Miheretu BA, Yimer AA. Spatial variability of selected soil properties in relation to land use and slope position in Gelana subwatershed, Northern highlands of Ethiopia. Phy. Geograp. 2018;39(3):230–245.
- Tening AS, Hornibrook E, Chuyong GB, Lifongo LL. The influence of seasonal changes in hydrology and nutrient cycling in West African tropical mangroves. Technical Report, Research Project No. RC-14039, International Atomic Energy Agency (IAEA), Vienna, Austria. 2011;15.
- Fonge BA, Focho DA, Egbe EA, Tening AS, Fongod AN, Neba GA, Mvondo Ze A. The effects of climate and edaphic factors on plant colonisation of lava flows on mount Cameroon. J. Ecol. Nat. Environ. 2011;3:255-267.

- Finda BJ. Gender and social issues of rice-based farmers in Rokupr, Kambia District, during the 2005/06 cropping season. Agric. Innovation Sustainable Dev. 2009;2(1):28-40.
- 19. Munsell C. Munsell Soil Colour Charts. Munsell Colour Company Inc, Maryland, USA; 2000.
- 20. Gee GW. Particle size analysis. In: Jacob HD, Topp GC. (ed). Method of Soil Analysis. Part 4- Physical Methods. Soil Sci. Soc. Am. Madison WI. USA. 2002;201-414.
- Klute A. Water retention: Laboratory methods. In: Klute A (Ed.). Methods of soil analysis. Part 1. Physical and mineralogical methods. Am. Socf Agronom. Madison, Wisconsin. 1982;635-662.
- IITA. Selected methods for soils and plant analysis. Manual series No. 1. International Institute of Tropical Agriculture, Ibadan, Nigeria; 1979.
- 23. Tchuenteu F, Schalk B. Methods of the Ekona laboratory for soil, plant, water and fertilizer analysis. Part I: Routine methods for soil analysis, and Part II: Methods for plant analysis. FAO/UNDP Soil Resources Project Manual 3, Version 3.1. IRA Ekona, Cameroon; 1988.
- 24. Murphy J, Riley JP. A modified single solution method for determination of phosphate in natural waters. Anal. Chim. Acta. 1962;27:31-36.
- Thomas GW. Exchangeable cations. In: Page et al (Eds.). Methods of soil analysis. Part 2. Chemical and microbiological method. Am. Soc. Agron. Madison, Wisconsin. 1982;159-166.
- 26. Barnhisel R, Bertsch P. Aluminium. In: Page et al (Eds.). Methods of Soil Analysis. Part 2. Chemical and Microbiological Properties, American Society of Agronomy, Madison, Wisconsin; 1982.
- 27. Amusan AA, Shitu AKM, Orewole O. Assessment of changes in selected soil properties under different land-use in Obafemi Awolowo University Community, Ile-Ife, Nigeria. J. Environ. Agric. Food Chem. 2006;5:1178-1184.
- Nnaji GU, Anderson SH, Gantzer CT. Evaluation of physico-chemical properties of soils under selected land utilization types. J. Agric. Food Environ. Extension. 2002;3(1):27-33.

- 29. Foth HD. Fundamental of Soil Science. John Wiley and Sons, Inc. USA. 1984;435.
- Manga VE, Cheo ES, Agyingi CM, Shemang EM. Mineralogy and geochemistry of soils developed along the slopes of Mt. Cameroon, West Africa. J. Afr. Earth Sci. 2013;81:82–93.
- 31. Ngane EB, Tening AS, Ehabe EE, Tchuenteu F. Potentials of some cement by-products for liming of an acid soil in the humid zone of South-western Cameroon. Agric. Bio. J. N. Am. 2012;3(8):326-331.
- Galloway JN, Noston SA, Church MR. Fresh water acidification from atmospheric deposition of sulphuric acid. A conceptual model. Environ. Sci. Technol. 1983;17: 541-554.
- 33. Widowati S,Hidayati K, Wahyu F. Soil amendment impact to soil organic matter and physical properties on three soil types after cultivation AIMS Agriculture and Food. 2020;5(1):150-168.
- Zhao Y, Chen y, Dai H, Cui J, Wang L, Sui P. Effects of organic amendments on the improvement of soil nutrients and crip yield in Sandy soils during a 4-year field experiement in Huang-Huai-Plain, Northern China. Agronom. 2021;11:1-15.
- Ndukwu BN, Idigbor CM, Onwudike SU, Chukwuna MC. Evaluation of the effects of selected agricultural land utilization types on soil properties in Nando Southern Nigeria. Int. J. Sustainable Agric. 2010; 2(2):34-38.
- Gonzalez-Perez J A, Gonzalez-Vila F J, Almendros G, Knicker H. The effect of fire on soil organic matter – a review. Environment International. 2021;30:855-870
- 37. Lal R. Cropping systems and soil quality. J. Crop Production. 2003;8(1):35-52.
- 38. Asongwe GA, Yerima BPK, Tening AS. Spatial variability of selected physico-

chemical properties of soils under vegetable cultivation in urban and periurban wetland gardens of Bamenda municipality, Cameroon. African Journal of Agricultural. 2016;11:74-86

- 39. Le Mare PH. Rock phosphate in agriculture. Exp. Agric. 1991;27(4):413-422.
- Uzoho BU, Oti NN, Ngwuta A. Fertility status under land-use types on soils of similar lithology. J. Am. Sci. 2007;3(4):20-29.
- 41. Ezeaku PI, Davidson A (2008). Analytical situations of land degradation and sustainable management strategies in Africa. J. Agri. Soc. Sci., 4: 42–52.
- 42. Tekwa IJ, Belel MD. Impacts of traditional soil conservation practices in sustainable food production. J. Agric. Soc. Sci. 2009; 5:128–130.
- 43. De la Cruz-Amo L, Bañares-de-Dios G, Cala V. Tradeoffs among aboveground, belowground, and soil organic carbon stocks along altitudinal gradients in andean tropical montane forests; 2020.
- 44. Ritu V. Gender, land and livelihoods in East Africa: Through farmers' eyes. International Development Research Centre: Ottawa, Canada; 2001.
- 45. Irfan M, Muhammad S, Khan GA, Asif M Role of mass media in the dissemination of agricultural technologies among farmers. Int. J. Agri. Biol. 2006;8:417-419.
- 46. Irfan M, Muhammad S, Khan GA, Asif M. Role of mass media in the dissemination of agricultural technologies among farmers. Int. J. Agri. Biol. 2006;8:417-419.
- 47. Ritu V. Gender, land and livelihoods in East Africa: Through farmers' eyes. International Development Research Centre: Ottawa, Canada; 2001.

© 2022 Tangunyi et al.; This is an Open Access article distributed under the terms of the Creative Commons Attribution License (http://creativecommons.org/licenses/by/4.0), which permits unrestricted use, distribution, and reproduction in any medium, provided the original work is properly cited.

Peer-review history: The peer review history for this paper can be accessed here: https://www.sdiarticle5.com/review-history/79780